Current Status of the Aerosols-Clouds-Convection-Precipitation (ACCP) Decadal Survey Study

Scott Braun, Science and Applications Leadership Team (SALT) co-lead

Other SALT Members: Arlindo da Silva (GSFC), Graeme Stephens (JPL), Duane Waliser (JPL), Walt Petersen (MSFC), Rich Ferrare (LaRC), Dave Winker (LaRC), Meloë Kacenelenbogen (ARC), Dalia Kirschbaum (GSFC), Ali Omar (LaRC), Emily Berndt (MSFC)

ACCP Study Management Team: Vickie Moran (GSFC), Chip Trepte (LaRC), Deb Vane (JPL)


Science Impact Team (SIT) Co-Leads: Jay Mace (U. Utah), Jens Redemann (U. OK) Science Community Committee Co-Leads: Sue van den Heever (CSU), Greg Carmichael (U. IA)

Joint PI Meeting of JAXA Earth Observation Missions FY2020

January 19, 2021

## Outline

- Decadal Survey and ACCP Science Objectives
- ACCP Measurement Capabilities
- Final 3 Architectures
- Summary



## 2017 DS Recommendations : A & CCP

- The 2017 Decadal Survey (DS) recommended <u>cost-capped missions</u> with specified caps, creating challenges for teams to envision new science but ensure an implementable observing system.
- <u>Aerosols (A)</u> and <u>Clouds, Convection & Precipitation (CCP)</u> represent 2 of the 5 Designated Observables (DOs) recommended by the DS.

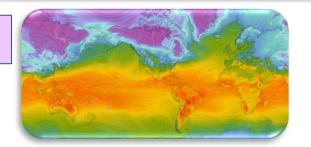
	Aerosols (A)	Clouds, Convection & Precipitation (CCP)
Observable Priorities	Aerosol properties, aerosol vertical profiles, and cloud properties to understand their effects on climate and air quality	Coupled cloud-precipitation and dynamical state for monitoring global atmospheric hydrological cycle and understanding contributing processes and cloud-climate feedback
Anticipated Measurement Approaches*	Backscatter lidar and multichannel, multi-angle/ polarization imaging radiometer	Radar(s), potentially with Doppler capability, with multi-frequency passive microwave and sub-mm radiometer

\*Space-based, with expectations of complementary suborbital field programs with more capable airborne instruments.

## ACCP Key Science Questions

- **Q1** Convective Storm Processes: Why do storms form when and where they do, and how do they grow to produce heavy rainfall?
- **Q2** Air Pollution Processes and Distribution: Why do air-quality events that adversely impact human health, agriculture, and ecosystems occur where and when they do?
- **Q3** Climate Sensitivity and Feedback: How will changes to clouds and aerosol particles influence the future climate of the Earth?

Overarching Goal: Characterize the Role of Aerosols, Clouds, & Precipitation in Weather, Climate, and Air Quality Prediction



#### **ACCP** at a Glance

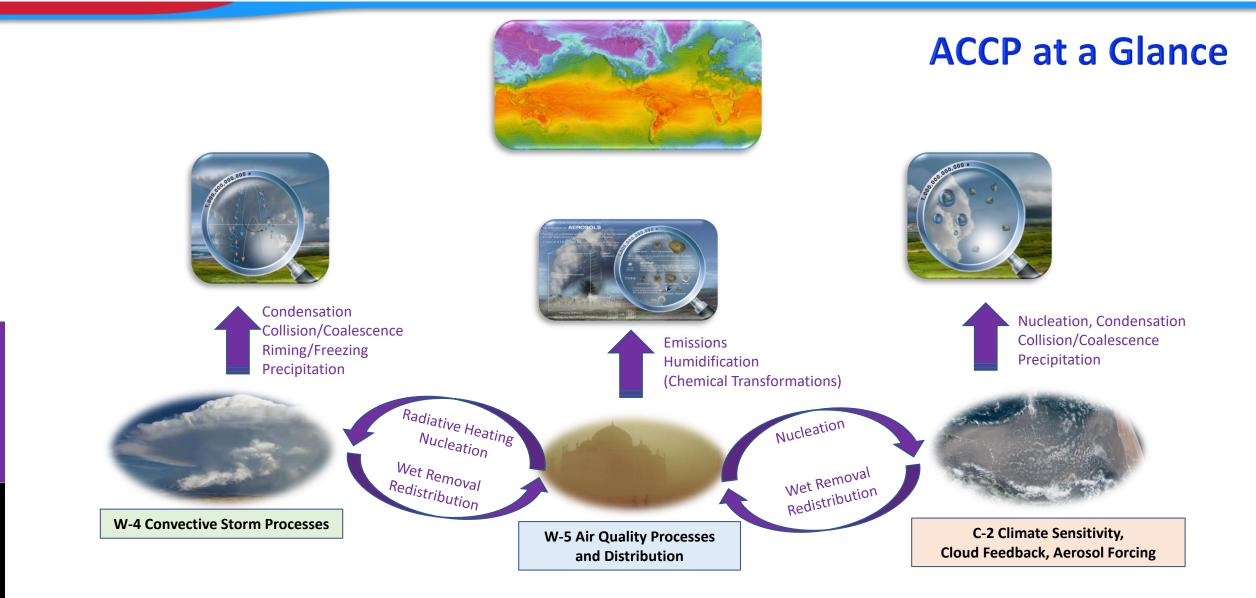
W-4 Convective Storm Processes

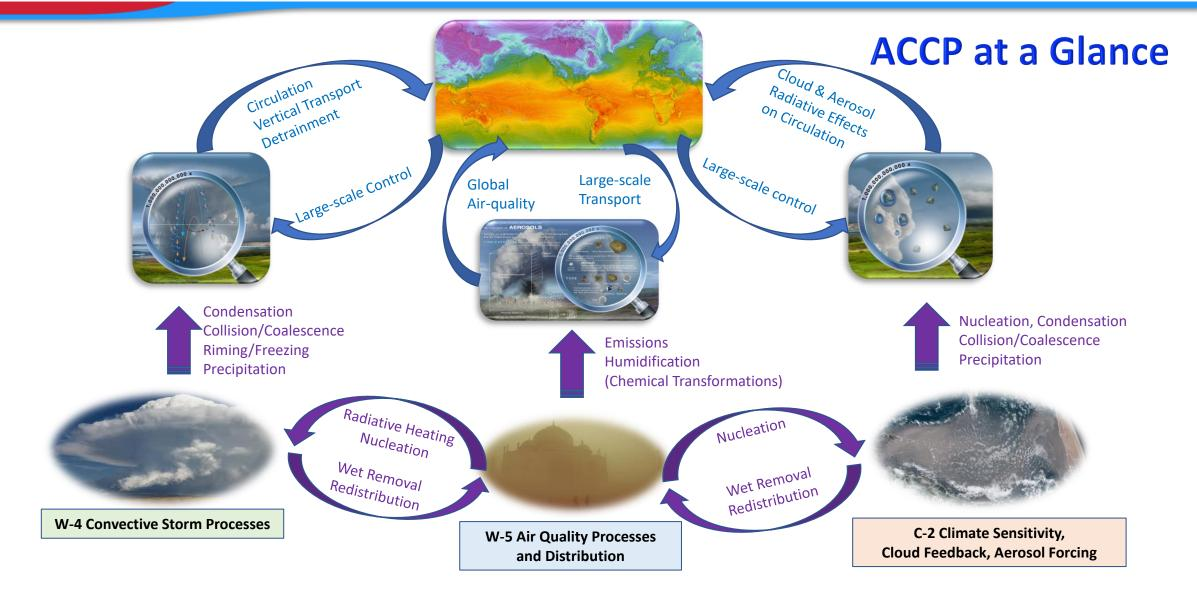
the second

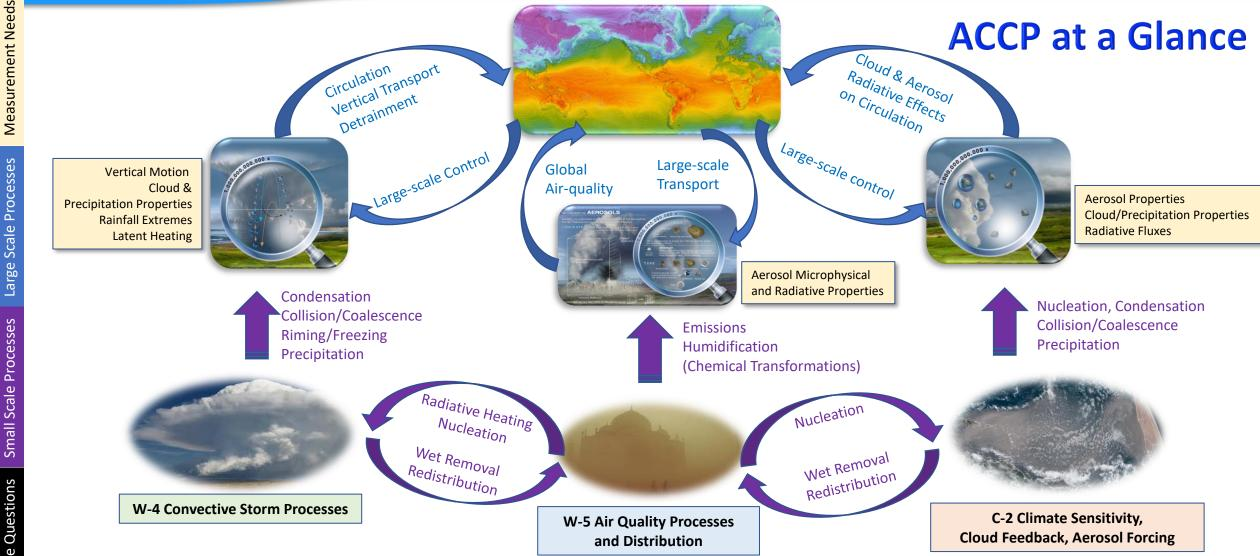
W-5 Air Quality Processes and Distribution

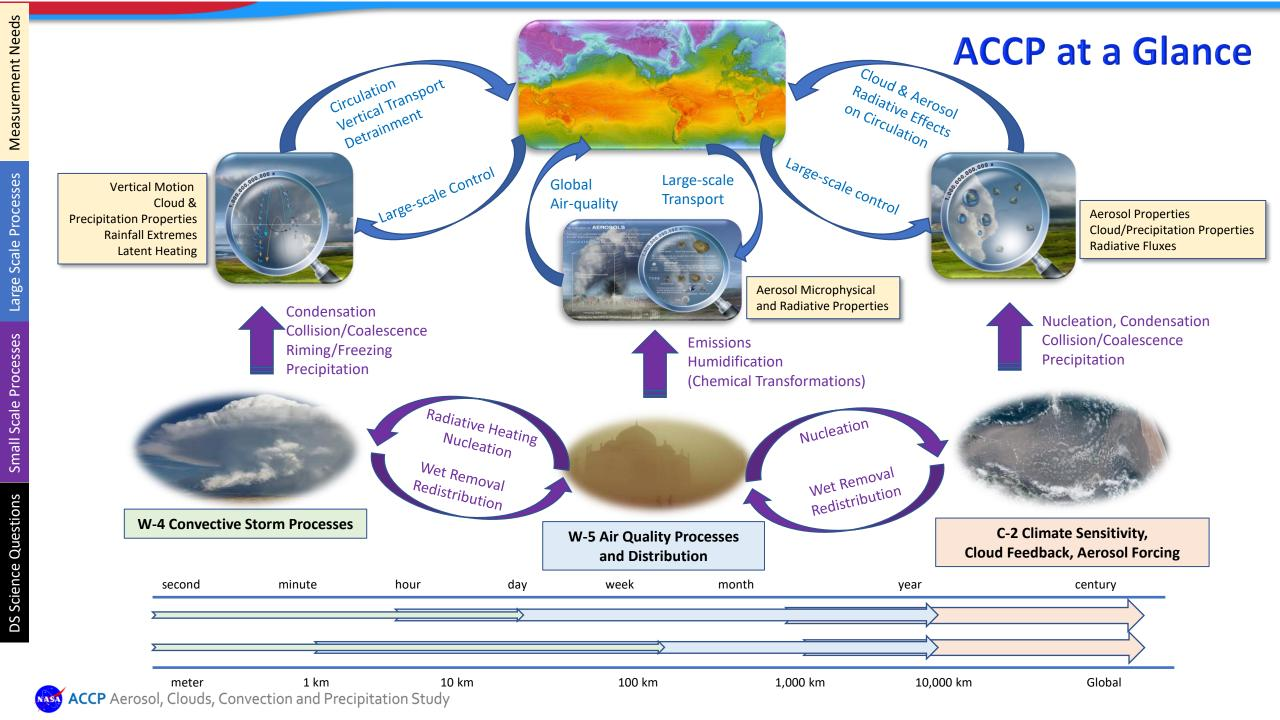
C-2 Climate Sensitivity, Cloud Feedback, Aerosol Forcing











# CORE MEASUREMENT CAPABILITIES

#### RADAR

Multi-wavelength (W, Ka and/or Ku) Doppler or "Delta-T"

**POLARIMETER** Multi-wavelength, VNIR-SWIR; Multi-angle

#### LIDAR

Multi-wavelength (2 visible, maybe 1 UV) Backscatter and/or HSRL

## Additional instruments considered:

- Tandem stereo cameras
- Aerosol limb sounder
- Moisture limb sounder

#### **SPECTROMETER**

Multi-wavelength (UV-VIS-NIR-SWIR-LWIR-FIR) reflectances and brightness temperatures

ACCP requires a suite of spaceborne instruments\* to measure and characterize the complexity of hydrometeors and aerosols.

\*To also include as, or more capable, airborne in-situ and remote sensing instruments, deployed in synergistic/complementary suborbital campaigns.

RADIOMETER

Multi-wavelength Microwave

(~100-900 GHz), "Delta-T"

#### Top Candidates for Final 3 Architectures—Two Polar Orbit Only Solutions



#### *"All-In" International Only 1 Launch 2031*

#### **De-Scope Options:**

- 1. Descope ALI/SHOW
- 2. Descope Camera dt
- 3. Descope UV lidar channel

*Note: If prohibited from International LV then this option exceeds cap* 

#### Option 1

- W-, Ka-, Ku-band Doppler and dBZ (JAXA Ku), with wide Ku swath
- Microwave radiometer (118-880 GHz)
- 355 (CNES) and 532 nm HSRL, 1064 nm backscatter lidar
- Polarimeter (550 km swath, 0.5 km resolution)
- Spectrometers (LUUV, VIS, NIR, SWIR, LWIR, FIR)
- Time-differenced stereo camera measurements
- Aerosol and humidity limb sounders (CSA)

#### Option 2

• Replaces JAXA Ku with U.S. nadir-only Ku for significant cost savings

Science Implementation Strategies

#### Top Candidates for Final 3 Architectures—Dual Orbit Solution



**Early Science Option** 1<sup>st</sup> Launch As Early as 2027-2028

#### **De-Scope Options:**

- 1. Descope Camera dt
- 2. Descope Ku to Ka in inclined orbit

Polar component changes:

- Moves Ku Doppler, dBZ to inclined orbit
- Removes 355 nm channel from lidar
- Moves stereo cameras to inclined orbit

Added inclined component:

- W-band dBZ, Ku-band Doppler and dBZ
- Microwave radiometer (118-880 GHz)
- 532 and 1064 nm backscatter lidar
- Polarimeter (1130 km swath, 1 km resolution)
- Time-differenced stereo camera measurements

## Summary

- ACCP science focused on convection, aerosol distribution and processes, and climate sensitivity and related forcing
- Key active measurements include multi-frequency Doppler radar and HSRL lidar, combined with synergistic passive measurements
- Architectures narrowed to 3 choices
- Notional launch time frame:
  - Polar only in 2031
  - Dual orbit in ~2027-2028 for inclined, 2031 for polar

## Extra slide

ACCP Aerosol, Clouds, Convection and Precipitation Study

## **Time-Differenced Stereo** Cameras

100

10

0.1

1550

1500

1450

1400

+2

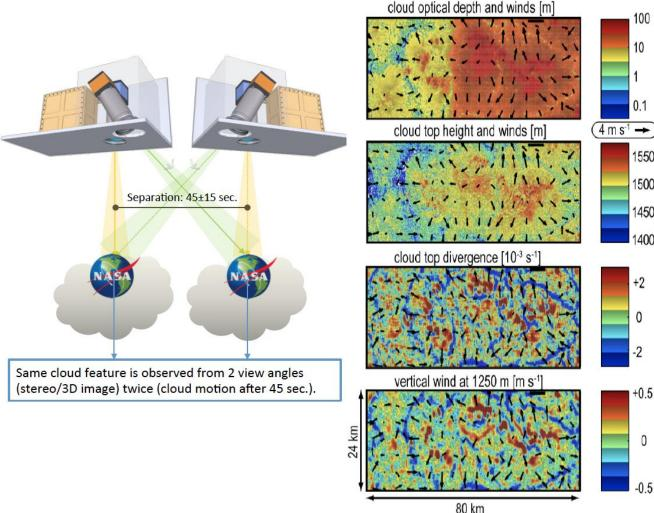
0

-2

+0.5

0

-0.5



#### From R. Marchand, A. Davis, L. Forster, and M. Kurowski

ACCP Aerosol, Clouds, Convection and Precipitation Study,

### Aerosol and Moisture Limb Sounding

- SHOW addresses environmental humidity profiles important to high clouds and their radiative impacts
- ALI obtains profiles of UTLS aerosols, cloud properties

