ScanSAR mosaic dataset


M. Shimada and D. Sango


Slope correction : SRTM3


Ortho-rectification


Mosaicking regional areas

South East Asia









Summary

ScanSAR Mosaic (ortho-rectified and slope corrected) can be generated.

Along Track stripes can be visible slightly. They can be eliminated by filtering process.